

#### Region agricultural characterization

25 may 2021



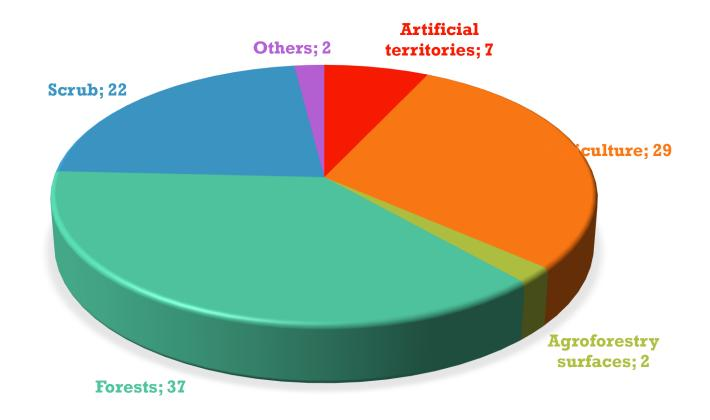
- North of Portugal
- Subregion: AVE (NUTS III)
- County: Vila Nova de Famalicão
- Parish: Joane

### Region characterization

- Our region is located in the northern coastal region of Portugal.
- It is densely populated.
- The main economic activities are linked to trade and industry.
- Agriculture has been decreasing in the country and in this region.

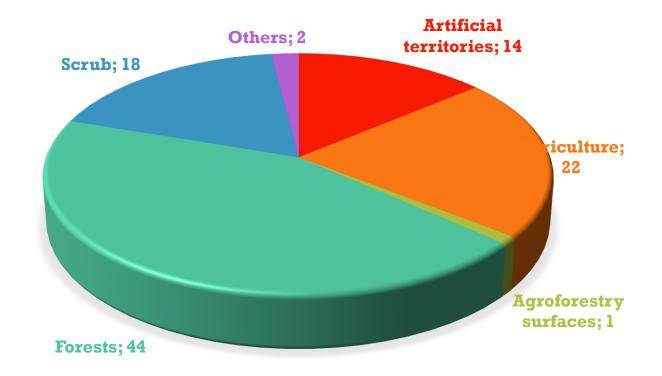
#### North

Classes of land use and occupation

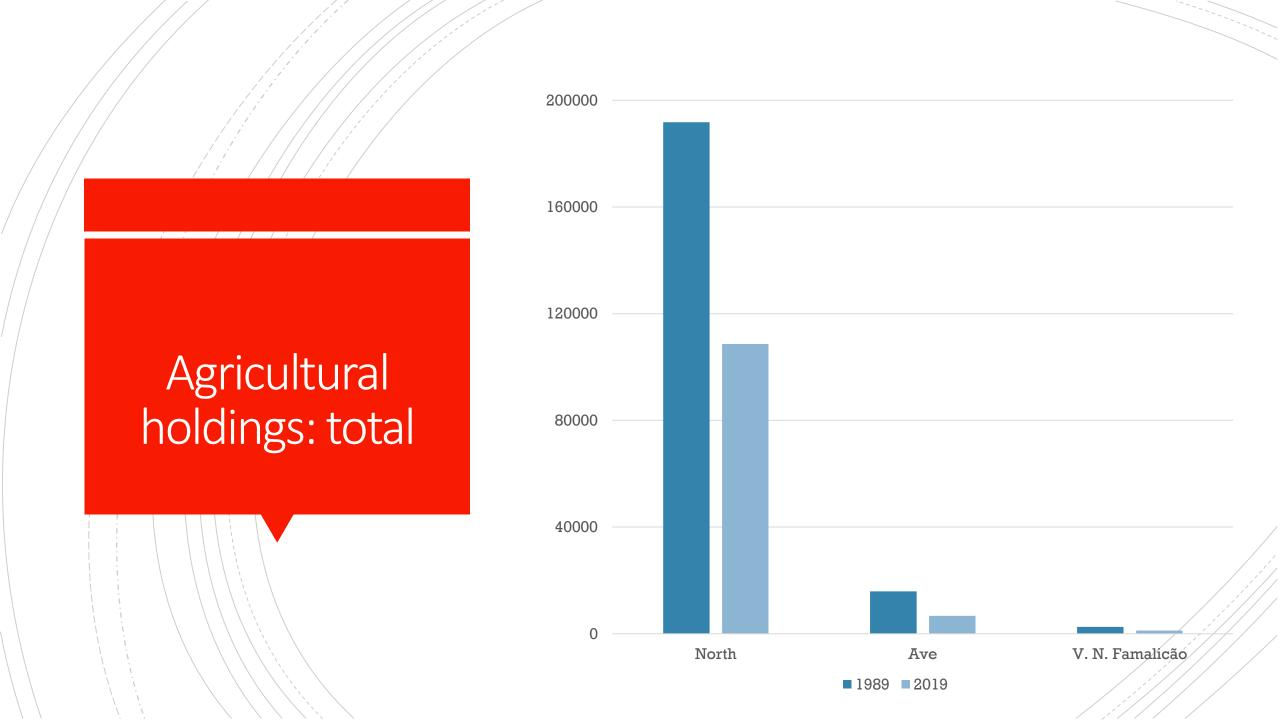


#### Ave Subregion

Classes of land use and occupation



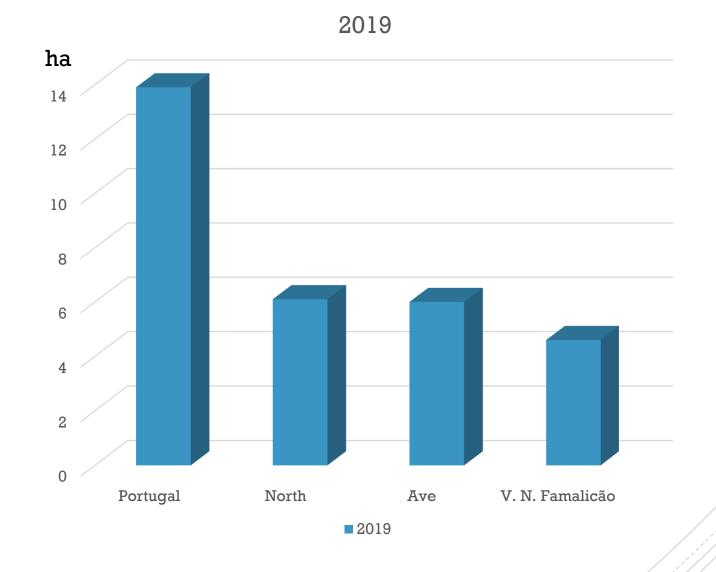






# Average size of agricultural holdings

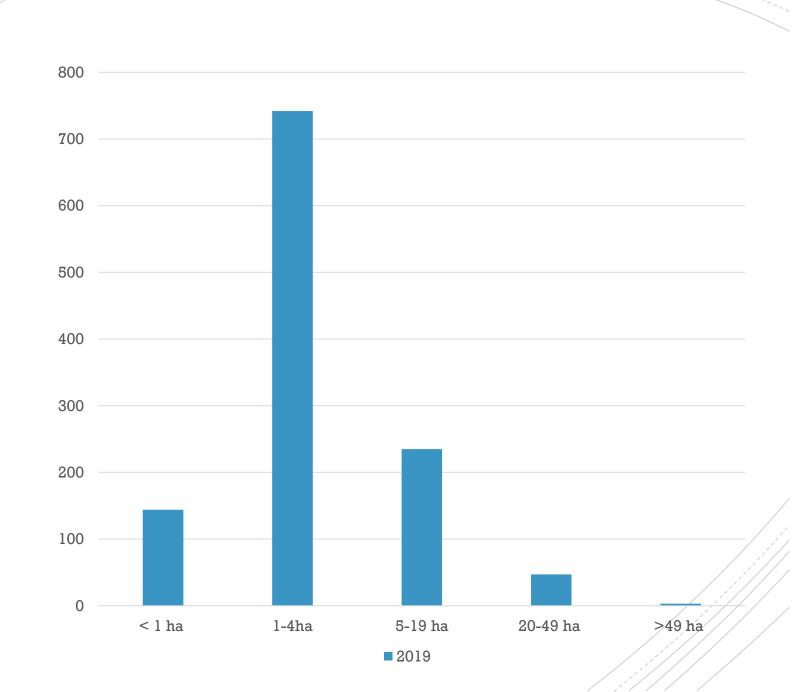
Dimensão média das explorações agrícolas





## Agricultural holdings by size

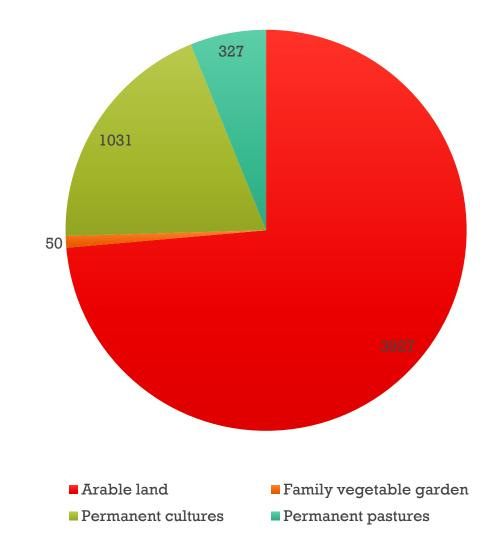
Most agricultural holdings are small in size.



Used agricultural area in V. N. Famalicão

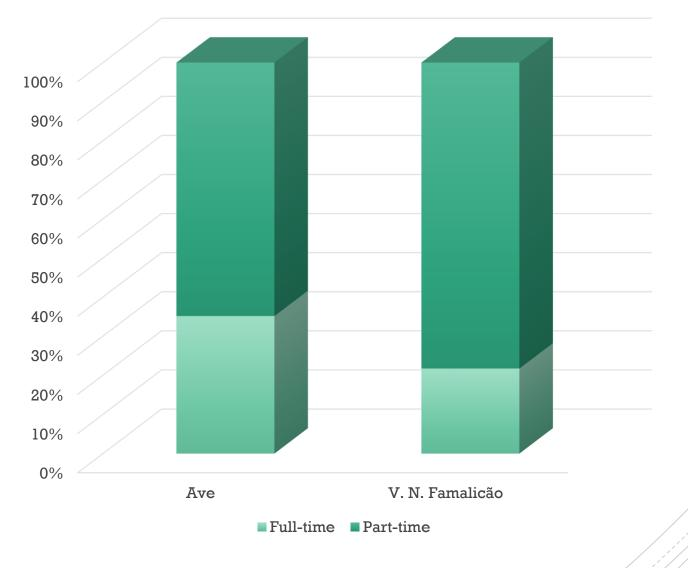
Superfície agrícola utilizada

N.° of ha




#### Work duration


Regime de duração de trabalho



Font: <a href="https://www.pordata.pt">www.pordata.pt</a>



- Agriculture appears as a second activity for most of those who work in it.
- The income of agriculture workers was 672,9€ per month, in 2018.





Agriculture based on traditional techniques, oriented towards self-consumption.

•Farms equipped in a modern way, oriented towards the export of products.



